



PHOTOGRAPHIC SIMULATION

PROPOSED WIRELESS COMMUNICATIONS FACILITY

SITE LOCATION MAP

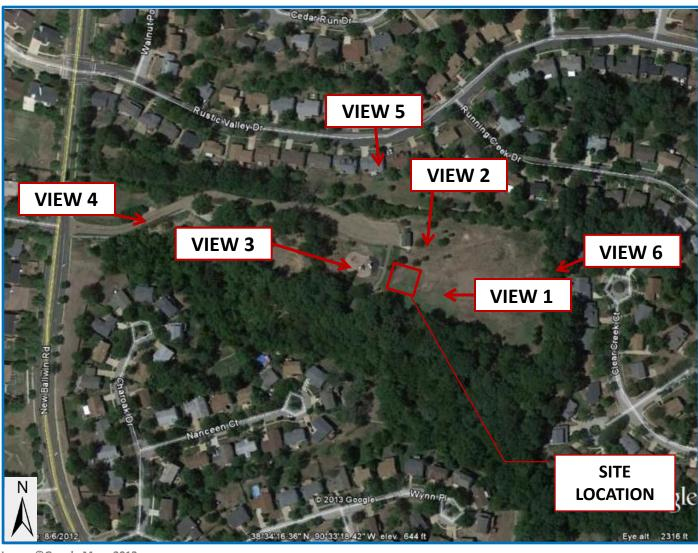


Image ©Google Maps 2013

The included Photographic Simulation(s) are intended as visual representations only and should not be used for construction purposes. The materials represented within the included Photographic Simulation(s) are subject to change.

SITE NUMBER: MO2316

SITE NAME: BIG BEND & OAK COMMONS

SITE ADDRESS: 500 NEW BALLWIN ROAD

BALLWIN, MO 63011

DATE: 01/20/13

APPLICANT: AT&T WIRELESS

CONTACT: GEORGE XENOS

BLACK & VEATCH

(913) 458-9127







EXISTING VIEW 1 – LOOKING WEST

PROPOSED AT&T **EQUIPMENT COMPOUND**











PHOTOGRAPHIC SIMULATION -

VIEW 2 - LOOKING SOUTH



EXISTING VIEW 2 – LOOKING SOUTH

MONOPINE

PROPOSED AT&T **EQUIPMENT COMPOUND**



PROPOSED AT&T 125'-0"







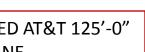
PHOTOGRAPHIC SIMULATION -



EXISTING VIEW 3 – LOOKING SOUTHEAST

> PROPOSED AT&T 125'-0" **MONOPINE**

PROPOSED AT&T **EQUIPMENT COMPOUND**











125' Elevation

EXISTING VIEW 4 – LOOKING EAST

View looking East

BALLOON TEST ELEVATION

PHOTOGRAPHIC SIMULATION – VIEW 4 - LOOKING EAST



PROPOSED AT&T 125'-0"
MONOPINE





BALLOON TEST ELEVATION



EXISTING VIEW 5 – LOOKING SOUTH

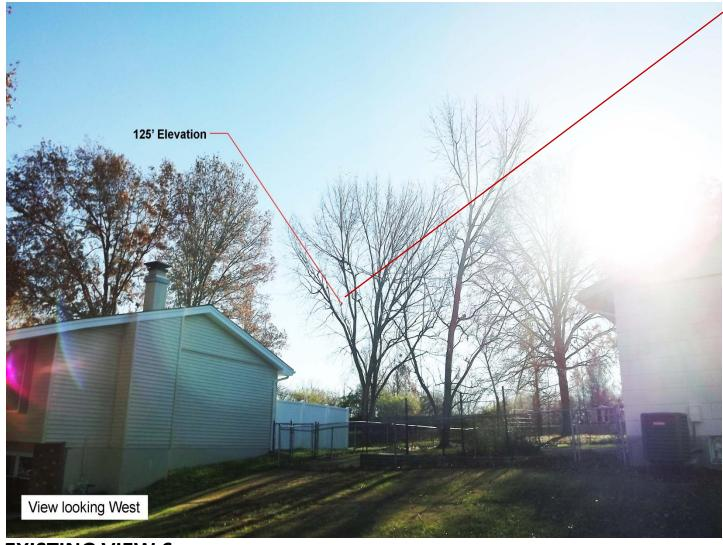


PROPOSED AT&T 125'-0" MONOPINE





BALLOON TEST ELEVATION



EXISTING VIEW 6 – LOOKING WEST



PROPOSED AT&T 125'-0" MONOPINE

